



International Journal of Advanced Biological and Biomedical Research 5(3) (2017) 112-

115

Journal homepage: www.ijabbr.com



Original Article

Changes of temperature regimes in Khuzestan

Seyede Maryam Afzali*

Physical Geographical, University of Isfahan, Isfahan, Iran

ARTICLE INFO

Article history: Received: 14 April 2017 Revised: 25 May 2017 Accepted: 21 June 2017 ePublished: 01 July 2017

Key words: Trend Temperature Kendall-Mann test Khuzestan

ABSTRACT

Temperature is one of the most important climate variables that many economic and social plans related to its changes. Because of The importance of this issue, this study investigated the changes of it in the province Khuzestan. Meteorological data that used in this study is mean temperature in annual and seasonal timescale. The study area is Abadan, Ahwaz, Dezful and Omidiye stations. For analyzing the trend, nonparametric Mann-Kendal test is used. The Results show that in annual time scale, at all selected stations, the uptrend is significant. Ahwaz and Omidiye stations, in all seasons, Abadan station in spring, summer and fall and Dezful station in the spring and summer have significantly up trends. However, Dezful in winter and autumn and Abadan station in winter has not been any trend.

Introduction

One of the popular methods for analyzing time series of meteorological data is analyzing of presence or absence of trend in them, because of gradual changes in natural and climate change or human activities (Hejam et al. 2008). In past half-century, overnight, day and hostelry in Iran increased Respectively 3, 1 and 2 degrees (Masoudian, 2005). The average annual temperature changes are generally indicated that changes in temperature is appearance in Mashhad plain so these changes can be named as climate change (Ebrahimi, 2005). Khoshal and Ghavidel (2008) analyzed minimum and maximum annual data of the absolute temperature by linear regression and Man-Kendall test. The results indicate the absolute minimum temperature does not have sudden and significant changes, while absolute maximum temperature has uptrend (Talebi et al, 2011). Azizi and Roshani (2008) examined climate change in the coast of Khazar .In most stations minimum temperature has positive trend and maximum temperature has negative trend. Certainly, time of starting changes is not same.Climate change is a board fluctuation in climate of a region .Now, global warming is part of climate change .It is one of the biggest challenges facing the world today. Rising global temperature, change weather patterns. Rinsing sea level is the consequences of climate change (Khosravi et al, 2010). Analyzing trend of monthly temperature in Zahedan indicate that temperature in most of months increase. In the season timescale, autumn and spring have more increasing trend (Tavossi, 2010). Results of Man-Kendall in HajiAbad Basin show that most of annual and monthly parameters of temperature in both stations (Parandak and KarimAbad) have uptrend (Khormizi et al. 2011). Alijani et al (2011) analyzed annual minimum and maximum temperature and indicate that most part of Iran have changes in both of them.28 of stations in west ,Northwest, Southwest, Northeast and Central Iran have increasing changes in mean of maximum temperature while Chabahar and Torbat Heydariye have down trend. Sabziparvar *et al* (2012) analyzed thermal parameters (Minimum, Maximum, Average), by using linear regression and nonparametric Mann-Kendall, in 10 synoptic stations in arid and semiarid regions. Results show that 70% of stations and in mean temperature at least 90% stations have significant positive trend. According to the province, the phenomenon of climate change can be an effective step toward economic development in the province. The purpose of this study was to evaluate temperature trend in order to management of different sources in Khuzestan.

Materials and Methods

Area of Khuzestan is 64075 and located between 29 degree and 57 minutes north latitude from the equator to 33 degrees, zero minutes, 47 degrees, and 40 minutes to 33 minutes of the prime meridian in Southwestern of

Iran. The selected station has been the longest Statistics of the other stations. The following table details the selected stations.

Table1. Location of selected stations

Stations	Longitude	Latitude	Height(M)
Abadan	48.15	30.22	6.6
Omidiye	49.39	30.46	34.9
Ahwaz	48.4	21.2	22.5
Dezful	48.23	32.24	143

Descriptive Analysis

Temperature conditions in selected stations indicate that maximum annual, spring and summer temperature happened in Omidiye station. Abadan has Maximum temperature of winter. Demartoon index show that all of stations (Abadan=4.3, Ahwaz=6.4&Omidiye=7.1) except Dezful (11.8) are in arid class while Dezful is in semiarid class.

Table2. Daily means temperature in annual and seasonal scale

Stations	Annual	Winter	Spring	Summer	Autumn
Abadan	25.5	15.7	30.5	35.3	20.6
Ahwaz	25.4	15.3	30.4	35.6	20.4
Omidiye	25.7	15.4	30.8	35.8	20.7
Dezful	24.1	13.9	28.7	34.5	19.2

To examine trend of changes in Iran, Data of mean temperature in stations that have more than 25-year is statistical data are used. Selected stations have the most complete statistical data between the other stations in Khuzestan. For analyzing the trend, Mann-Kendall test is used. This test is used for time series that do not follow statistical distributions. The other advantages of this method is that, interact trivial amounts in some of time series (Hejam et al, 1387). For drawing time series of sequential U (t) and U'(t) are calculated by Man-Kendall .In this method, sequential data of U_i and U'_I display graphically. If the values of Ui and U'i on several curves are to each other, there will be no changes or trend. However, where the curves intersect each other, curves exhibit location of starting changes approximately. When the curves cut each other within the range is the time of abrupt change and when they intersect outside the critical range indicate that having trend in time series(Talebi,1390).

Result and Discussion

Mann Kendall test is used in many studies over the world. It gives acceptable results. According to the results of this study, the province has been associated with a significant increase in temperature. Mann- Kendall test in selected stations have uptrend in annual scale. Here, For sake of abbreviation, Graphs are included in the annual time scale.

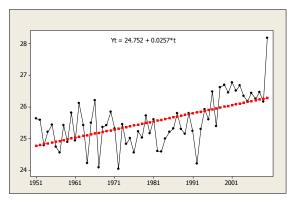


Figure 1. Temperature trend of Abadan

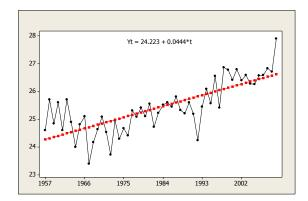


Figure 2. Temperature trend of Ahwaz

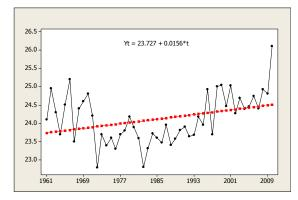


Figure 3. Temperature trend of Dezful

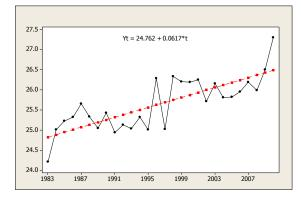


Figure 4. Temperature trend of Omidiye

The following table show observed trends, in annual and seasonal time scale:

Table3. Trends of station's annual and seasonal time scales

0midiye	Dezful	Ahwaz	Abadan	Stations
2.66	1.63	4.39	3.16	Annual
0.00	0.007	0.00	0.00	d
3.69	2.40	5.99	4.07	Z
Up trend	Nottrend	Up trend	Not trend	Winter
0.01	0.22	0.002	0.10	Ь
2.31	0.74	2.85	1.25	Z
Up trend	Up trend	Up trend	Up trend	Spring
0.00	0.00	0.00	0.00	Ь
3.97	3.16	2.66	4.86	Z
Up trend	Up trend	Up trend	Up trend	Summer
0.00	0.018	0.00	0.00	Ь
3.22	2.09	6.48	4.33	Z
Up trend	Nottrend	Up trend	Up trend	Autumn
0.003	0.02	0.00	0.00	Ь
2.66	1.63	4.39	3.16	Z

Table 4. Seasonal and annual temperature equation

Stations	Annual	Winter	Spring	Summer	Autumn
Abadan	$Y_t = 24.75 + 0.02t$	Y _{t=} 15.33+0.012t	Y _t =29.30+0.039t	$Y_t = 34.38 + 0.03t$	Y _t =19.98+0.02t
Ahwaz	Y _t =24.223+0.04t	Y _t =14.49+0.03t	Y _t =28.96+0.05t	Y _t =34.15+0.05t	Y _t =24.75+0.024t
Dezful	Y _t =23.727+0.015t	Y _t =14.370+0.0691t	Y _t =29.76+0.0716t	Y _t =34.948+0.05t	Y _t =19.98+0.046t
Omidiye	Y _t =24.762+0.06t	Yt=14.370+0.0691t	Y _t =29.76+0.0716t	Y _t =34.948+0.05t	Y _t =19.98+0.046t

References

Sabziparvar, A., Seyf, Z., Ghiyami, F. 2013. Anylze trend temperature in some of arid and semiarid stations. *Geography and development Journal*, 2: 117-138

Khoshhal, J., Ghavidelrahimi, Y., 2008. Application Kendall nonparametric test in estimating temperature. *Journal of geographical space*, 22.

Talebi, S., SheykhAlishahi, N., dehghani, N., 2011. Study of climate change in Kerman by Man-kendall test, Eleventh Conference on Irrigation and Evapotranspiration

Azizi, G.H., Roshani, M., 2008. Study of climate change in south coast of Khazar Sea by Man-kendall test. Geography researches. Number 64: 13-27.

Alijani, B., Mahmoodi, P., Saligheh M., Rigichahi A., 2011. Minimum and maximum annual variation in temperature in Iran. *Journal of geographical space*, 3:102-122

Sabziparvar, A., Mirgeloyebayat, R., Ghiyamishamami, F., 2013. Assess changes in temperature between day and night in some arid climates during the last five decades, Iran Physics research, and 27-37

Khormizi, M., Salmanpoor, L., Yaghobi, F., 2012. Assess trend of temperature in HajiAbad basin by Man-Kendall test, The First desert Conference

Tavossi T., Soraya M., Rahati, 2010. Assess trend of monthly temperature in Zahedan.Fourth Congress of the Islamic World Geographers

Khosravi, M., Esmaeelnejad, M., Nazaripoor, H., 2010. Climate change and the effects of it on Middle East water sources. Fourth Congress of the Islamic World Geographers

Hejam, S., Khoshkho, Y., Vandi, S.H., 2008. Assess trend of changes of precipitation in some selected stations of the central of Iran. Geographic Researches journal, number 64: 157-168

Masoudian, A., 2005. Reviews temperature trends in the past half century. *Geographic Researches journal*, 54: 29-44

Ebrahimi, H., Alizadeh, A., 2005. Assess changes of temperature in Mashhad plain as a climate change in region. *Geography research journal*. 76.

How to cite this manuscript: Seyede Maryam Afzali. Changes of temperature regimes in Khuzestan. International Journal of Advanced Biological and Biomedical Research 5(3), 2017, 112-115.